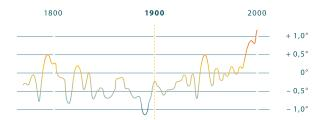
# **MISSION**

Addressing demanding scientific, interdisciplinary and social challenges in the fields of *climate change and economic* development in the Alpine region:

- How do ecosystems respond to the two basic trends:
   a) climate change and
   b) social and economic development?
- What are the scientific processes behind the observed changes?
- How to calibrate / optimize / standardize monitoring tools and methodological approaches in order to improve the prediction of changes?
- Which information need to be communicated in which way to society, economy and administrative bodies?

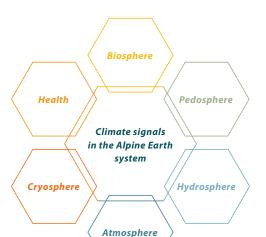


The Alps have warmed up by about  $+2^{\circ}$  C since 1900: nearly twice as much as the global warming trend.

## **OBJECTIVE**

Contributing to a better understanding of environmental processes in the Alpine region, VAO supports decision makers by balancing economic, social and environmental interests in a sustainable way. VAO is part of the European Alpine Convention as well as the Alpine Strategy of the EU.

The European Space Agency (ESA) and the Alpine Convention (AlpCon) are official VAO observers as well as the International Space Science Institute (ISSI).



Switzerland

# **VISION**

- Setting new standards in terms of developing new instrumentation (open hardware) in cooperation with industries
- Providing information products and data analysis tools tailored to the scientists needs (computing on demand)
- Scheduling measurement procedures harmonised between various measurement sites and customised to a specific application (operating on demand)
- Archiving and delivering data (and meta data) as well as value added information adjusted to specific requirements (data on demand)
- Delivering services addressing especially but not exclusively public needs (service on demand)

Motto
Scientific cooperation – joining forces
and resources
to avoid duplication of work

Goal

**Establishment** and **further development** of high altitude research institutions that address **pressing scientific and social issues** 

Concepts
Data, computing, operating and service
on demand









## **VAO RESEARCH STATIONS**

- **Environmental Research Station Schneefernerhaus** DE, 2 650 m
- **Schauinsland Observatory** DE, 1 284 m
- **Hohenpeißenberg Observatory** DE, 975 m
- Observatoire de Haute-Provence FR, 650 m
- **Station Alpine Joseph Fourier** FR, 2 058 m
- Vallot Observatory FR, 4 362 m
- Sentinel Alpine Observatory IT, 2 260 m
- **Eurac LT(S)ER** IT, 2 700 m
- **Sonnblick Observatory** AT, 3 106 m
- **Open-Air-Lab Kitzsteinhorn** AT, 3 203 m
- **High Altitude Research Station Jungfraujoch** CH, 3 580 m
- High Altitude Research Station Gornergrat CH, 3 135 m
- Otlica Observatory SI, 945 m

#### Associated stations

- Abastumani Astrophysical Observatory GE, 1700 m
- Alomar Observatory NO, 380 m
- **BEO Musala** BG, 2 925 m
- Observatory Panska Ves CZ, 315 m
- Aragats Space-Environmental Center AM, 2 000 m / 3 200 m
- **Observatory Lomnický štít** SK, 2 632 m

# CONTACT

### VAO Coordinator and Chair of the VAO Board

Prof. Dr Michael Krautblatter (TUM) m.krautblatter@tum.de

#### VAO Office (StMUV)


Dipl.-Ing. (FH) Birgit Einhellinger
Bavarian State Ministry of the Environment and Consumer
Protection, Rosenkavalierplatz 2, 81925 Munich
info@vao.bayern.de / www.vao.bayern.de

#### Credits

Bulgaria: C. Angelov BEO Moussala / France: F. Delbart / Georgia: G. Didebulidze Italy: Eurac / Norway: S. Jaax / Austria: L. Rasser ZAMG / Switzerland: N. Trauffer Slovenia: S. Stanic / Czech Republic: J. Simunek / Germany: M. Neumann Armenia: A. Chilingarian / Slovakia: Marek Šeregi

Designed by Larissa Anaïs Lawor / Printed by StMUV
© Copyright VAO Office / March 2024





# OBSERVE, UNDERSTAND, FORECAST, ACT

Network of European High Altitude Research Stations based in the Alps and similar mountain regions